

# Route 15 Congestion Report Improvements

**Board of Supervisors** 

**Business Meeting** 

**September 20, 2018** 





# **Decision Points**

Widening: Yes or No; and if Yes, limits of widening

- >Intersection Improvement(s):
  - North King Street
  - Whites Ferry Road/Raspberry Drive
  - Montresor Road

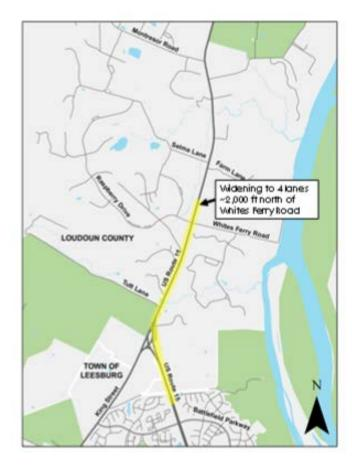
Limestone School Road: Should the road be realigned to connect to Route 15 at Montresor Road?





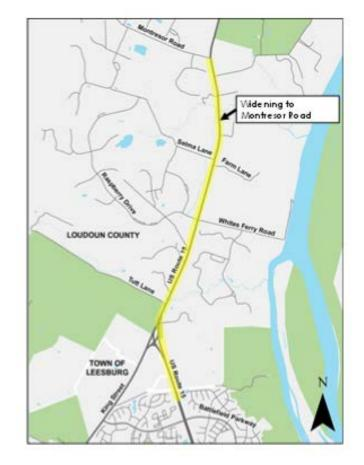
## **Extent of Widening on Route 15**

#### Battlefield Parkway to 2,000 feet north of Whites Ferry Road



#### **Battlefield Parkway to**

#### **Montresor Road**



# Route 15/North King Street Intersection Options

#### Flyover Ramp



#### **Continuous Green-T Intersection**



# Route 15/Whites Ferry Road/Raspberry Drive

New signal to accommodate 4-lane median divided roadway



### Route 15/Whites Ferry Road/Raspberry Drive

#### Two lane roundabout

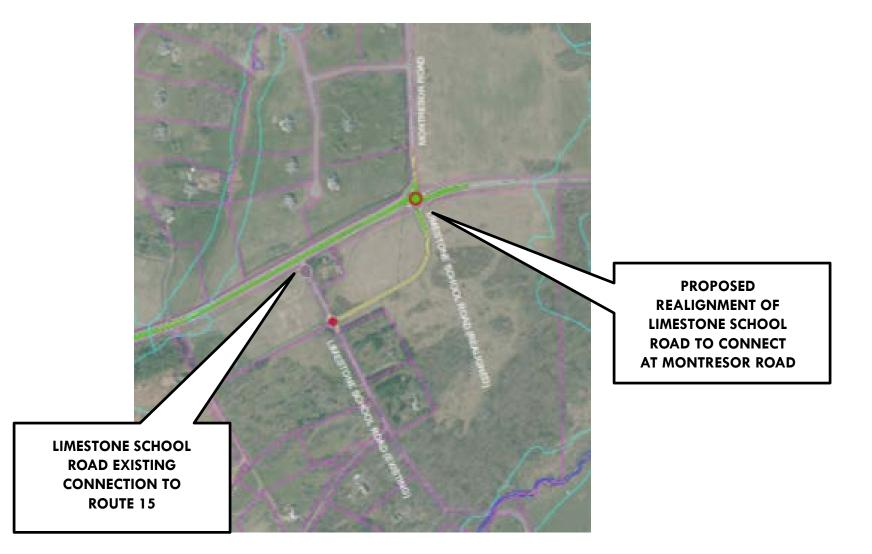


## Route 15/Whites Ferry Road/Raspberry Drive

#### Bow tie roundabout



#### Realignment of Limestone School Road to Connect with Montresor Road with 2-lane Roundabout



# **Context Sensitive Design Features**

- Collaborative involvement during the Design Process
- Roadway features such as:
  - Landscaping
  - Stone face walls
  - Fencing
  - Textured painted paved shoulders









#### **Staff Recommendations**

- 1. Widening: from Battlefield Parkway NE and Montresor Road, 4 lane median divided
- 2. North King Street: Continuous Green-T Intersection
- 3. Whites Ferry Road: Replace existing traffic signal with a new signal to accommodate 4-lane median divided roadway
- 4. Montresor Road: Realign Limestone School Road to connect to Route 15 at Montresor Road
- 5. Montresor Road: 2-Lane roundabout
- 6. Incorporate context sensitive design methodology and the Journey Through Hallowed Ground's design guidelines where feasible

